

A47/A11 Thickthorn Junction

Scheme Number: TR010037

Volume 2 2.5 Rights of Way and Access Plans

APFP Regulation 5(2)(k), 5(2)(o) and 5(4)

Planning Act 2008

Infrastructure Planning (Applications: Prescribed Forms and Procedure) Regulations 2009

March 2021



Infrastructure Planning

Planning Act 2008

The Infrastructure Planning (Applications: Prescribed Forms and Procedure) Regulations 2009

The A47/A11 Thickthorn Junction Development Consent Order 202[x]

RIGHTS OF WAY AND ACCESS PLANS

Regulation Number:	5(2)(k), 5(2)(o) and 5(4)
Planning Inspectorate Scheme	TR010037
Reference	
Application Document Reference	TR010037/APP/2.5
Author:	A47/A11 Thickthorn Junction Project Team, Highways England

Version	Date	Status of Version
Rev.0	March 2021	Application Issue



CONTENTS

1.	Introduction1
2.	Schedule of Plans in this Application Document2



1. INTRODUCTION

- 1.1.1. The Rights of Way and Access Plan (the "Plans") relate to an application made by Highways England (the "Applicant") to the Secretary of State of Transport, via the Planning Inspectorate (the "Inspectorate") under Section 37 of the Planning Act 2008 (PA 2008) for a Development Consent Order (DCO). If made, the DCO would grant consent for the A47/A11 Thickthorn Junction (the "Scheme"). A detailed description of the Scheme can be found in Chapter 2: The Proposed Scheme of the Environmental Statement (ES)(TR010037/APP/6.1)
- 1.1.2. The Plans comprise part of the suite of Application documentation and are included in the application for a DCO in compliance with Regulations 5(2)(k), 5(2)(o) and 5(4) of the Infrastructure Planning (Applications: Prescribed Forms and Procedure) Regulations 2009 (the "2009 Regulations"), which require:

5(2)(k) "where applicable, a plan identifying any new or altered means of access, stopping up of streets or roads or any diversions, extinguishments or creation of rights of way or public rights of navigation"

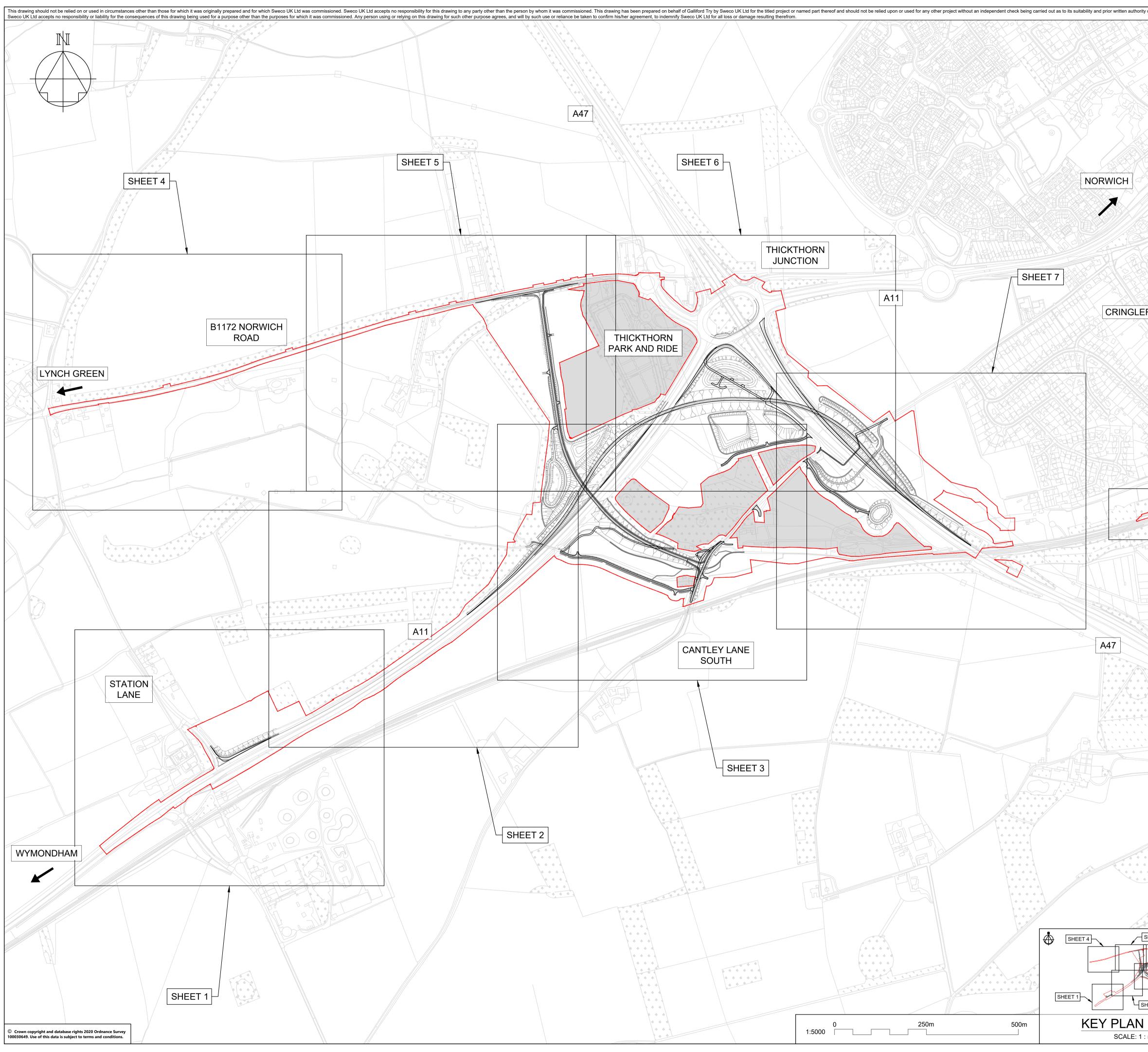
5(2)(o) "any other plans, drawings and sections necessary to describe the proposals for which development consent is sought, showing details of design, external appearance, and the preferred layout of buildings and structures, drainage, surface water management, means of vehicular and pedestrian access, any car parking to be provided, and means of landscaping;"

5(4) "where a plan comprises three or more separate sheets a key plan must be provided showing the relationship between the different sheets".

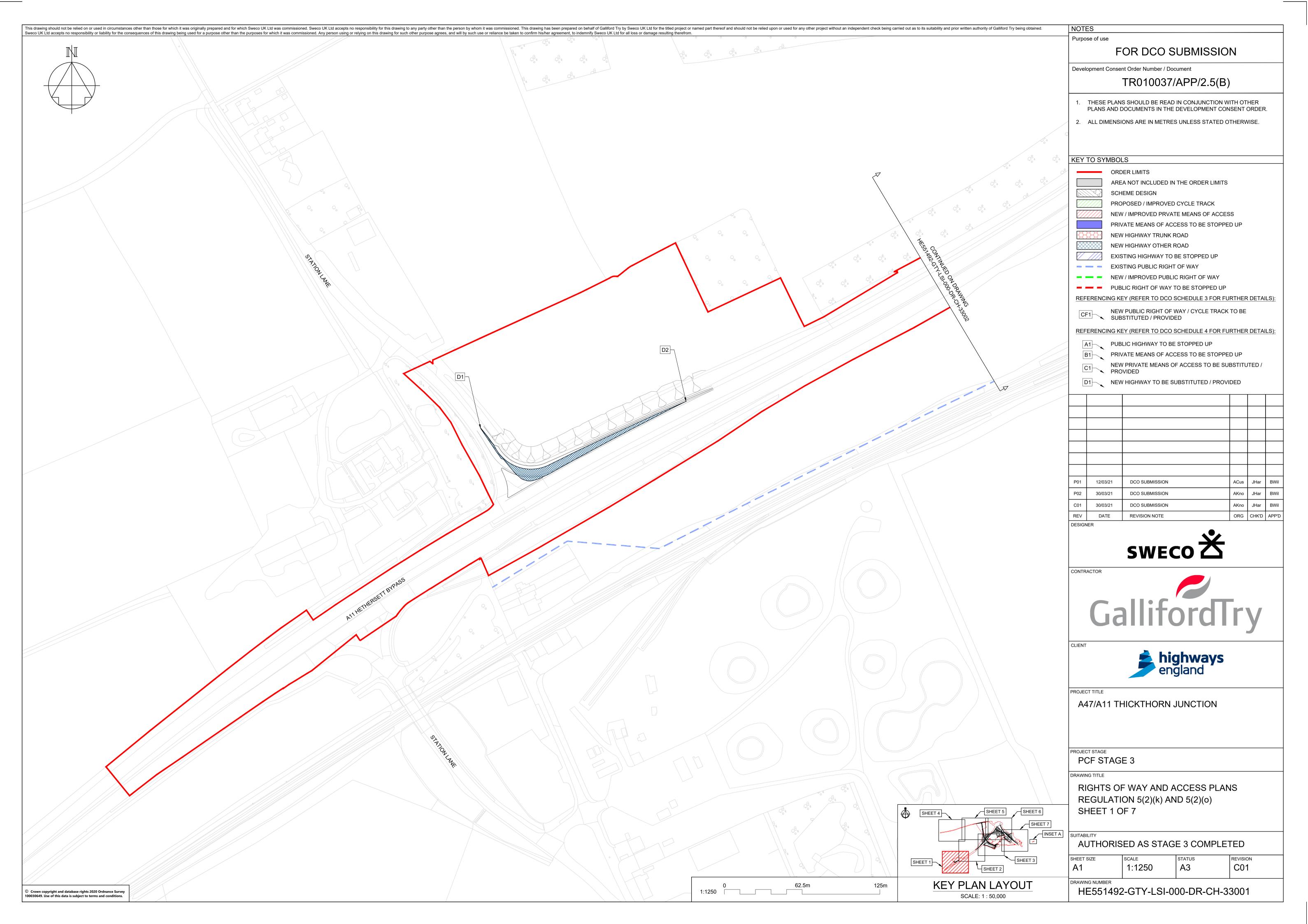
1.1.3. As the Plans are part of the application documentation, they should be read alongside and are informed by the other application documents. In particular, the Plans should be read alongside Schedules 3 and 4 of the draft DCO (TR010037/APP/3.1).

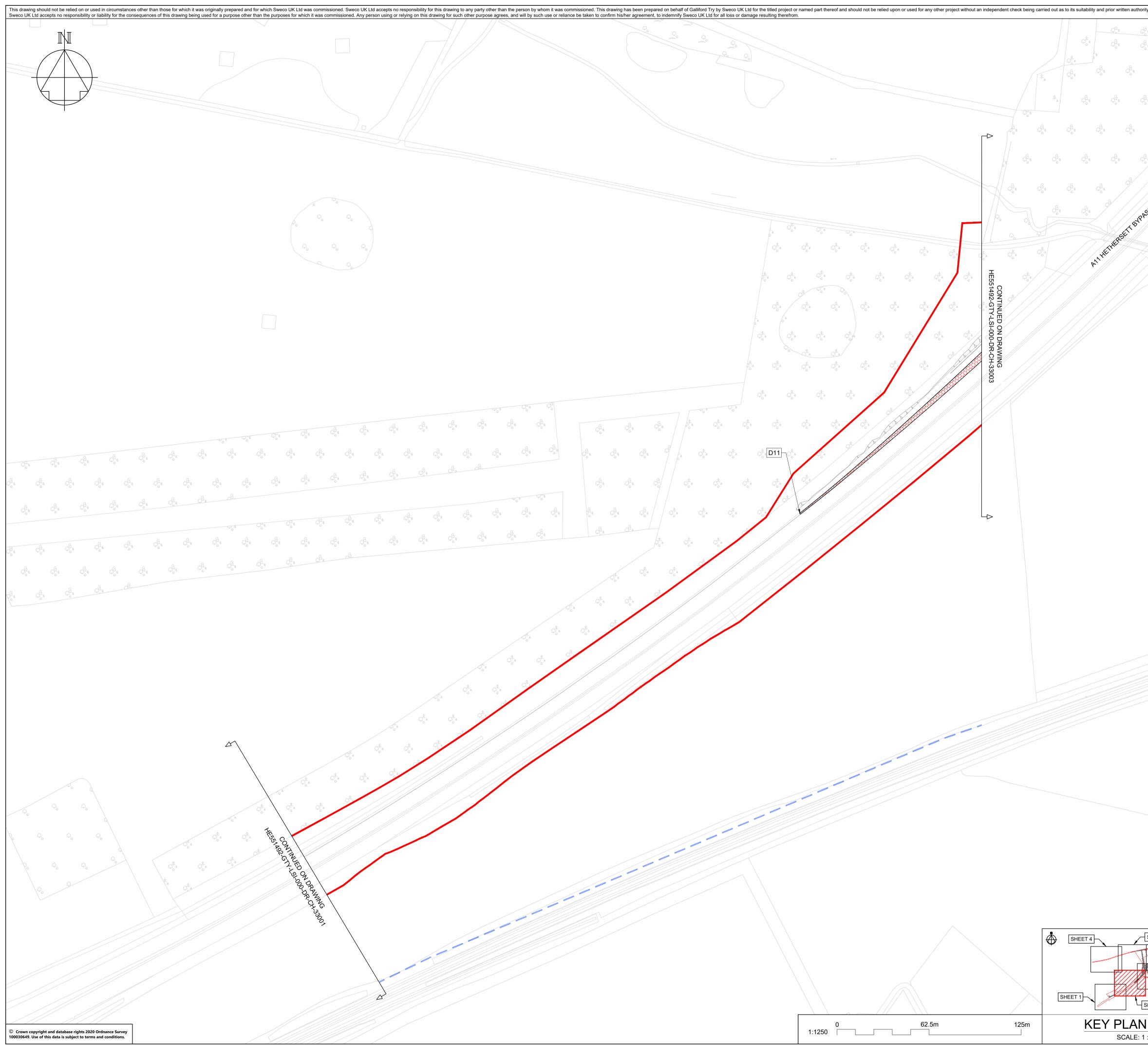
2. SCHEDULE OF PLANS IN THIS APPLICATION DOCUMENT

Document Title	DCO Document Number	Drawing Number	Rev
Rights or Way and Access Plans, Regulation 5(4) – Key Plan	TR010037/APP/2.5(A)	HE551492-GTY-LSI-000-DR-CH- 33000	C01
Rights or Way and Access Plans, Regulation 5(2)(k), 5(2)(o) Sheet 1 of 7	TR010037/APP/2.5(B)	HE551492-GTY-LSI-000-DR-CH- 33001	C01
Rights or Way and Access Plans, Regulation 5(2)(k), 5(2)(o) Sheet 2 of 7	TR010037/APP/2.5(C)	HE551492-GTY-LSI-000-DR-CH- 33002	C01
Rights or Way and Access Plans, Regulation 5(2)(k), 5(2)(o) Sheet 3 of 7	TR010037/APP/2.5(D)	HE551492-GTY-LSI-000-DR-CH- 33003	C01
Rights or Way and Access Plans, Regulation 5(2)(k), 5(2)(o) Sheet 4 of 7	TR010037/APP/2.5(E)	HE551492-GTY-LSI-000-DR-CH- 33004	C01
Rights or Way and Access Plans, Regulation 5(2)(k), 5(2)(o) Sheet 5 of 7	TR010037/APP/2.5(F)	HE551492-GTY-LSI-000-DR-CH- 33005	C01
Rights or Way and Access Plans, Regulation 5(2)(k), 5(2)(o) Sheet 6 of 7	TR010037/APP/2.5(G)	HE551492-GTY-LSI-000-DR-CH- 33006	C01
Rights or Way and Access Plans, Regulation 5(2)(k), 5(2)(o) Sheet 7 of 7	TR010037/APP/2.5(H)	HE551492-GTY-LSI-000-DR-CH- 33007	C01

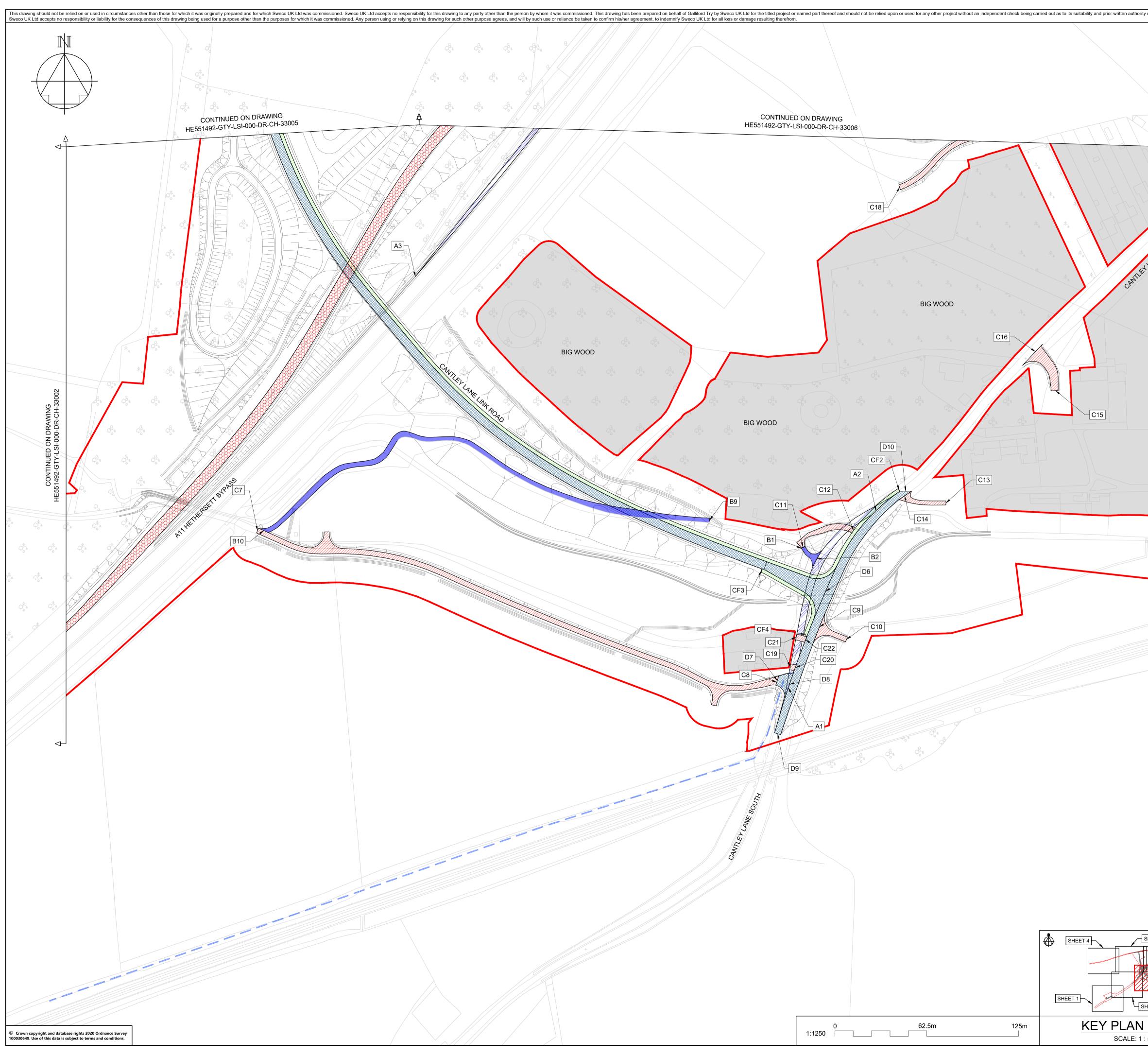


ty of Galliford Try being obtained.	NOT Purpo	ES ose of use							
	FOR DCO SUBMISSION Development Consent Order Number / Document								
	Development Consent Order Number / Document TR010037/APP/2.5(A)								
	 ALL DIMENSIONS ARE IN METRES UNLESS STATED OTHERWISE. THESE PLANS SHOULD BE READ IN CONJUNCTION WITH OTHER PLANS AND DOCUMENTS IN THE DEVELOPMENT CONSENT ORDER, IN PARTICULAR THE BOOK OF REFERENCE. 								
	KEY	AR	<u>_S</u> DER LIMITS EA NOT INCLUDED II HEME DESIGN	N ORDER LIMITS					
FORD									
	P02	30/03/21	DCO SUBMISSION		AKno	JHar	BWil		
	C01 REV	30/03/21 DATE	DCO SUBMISSION REVISION NOTE		AKno ORG	JHar CHK'D	BWil APP'D		
	CLIENT	RACTOR GC T	allifo	ghways gland		y			
•••	PROJE	CT STAGE							
	P	CF STAG	E 3						
SHEET 5 SHEET 6 SHEET 7	R	IGHTS OF EGULATI EY PLAN	F WAY AND A ON 5(4)	CCESS PLAI	NS				
			ED AS STAG	E 3 COMPLE	TED				
SHEET 3	SHEET A1	SIZE	scale 1:5000	status A3	REVISIO				
LAYOUT : 50,000		ING NUMBER	2-GTY-LSI-0	00-DR-CH-3	3000)			





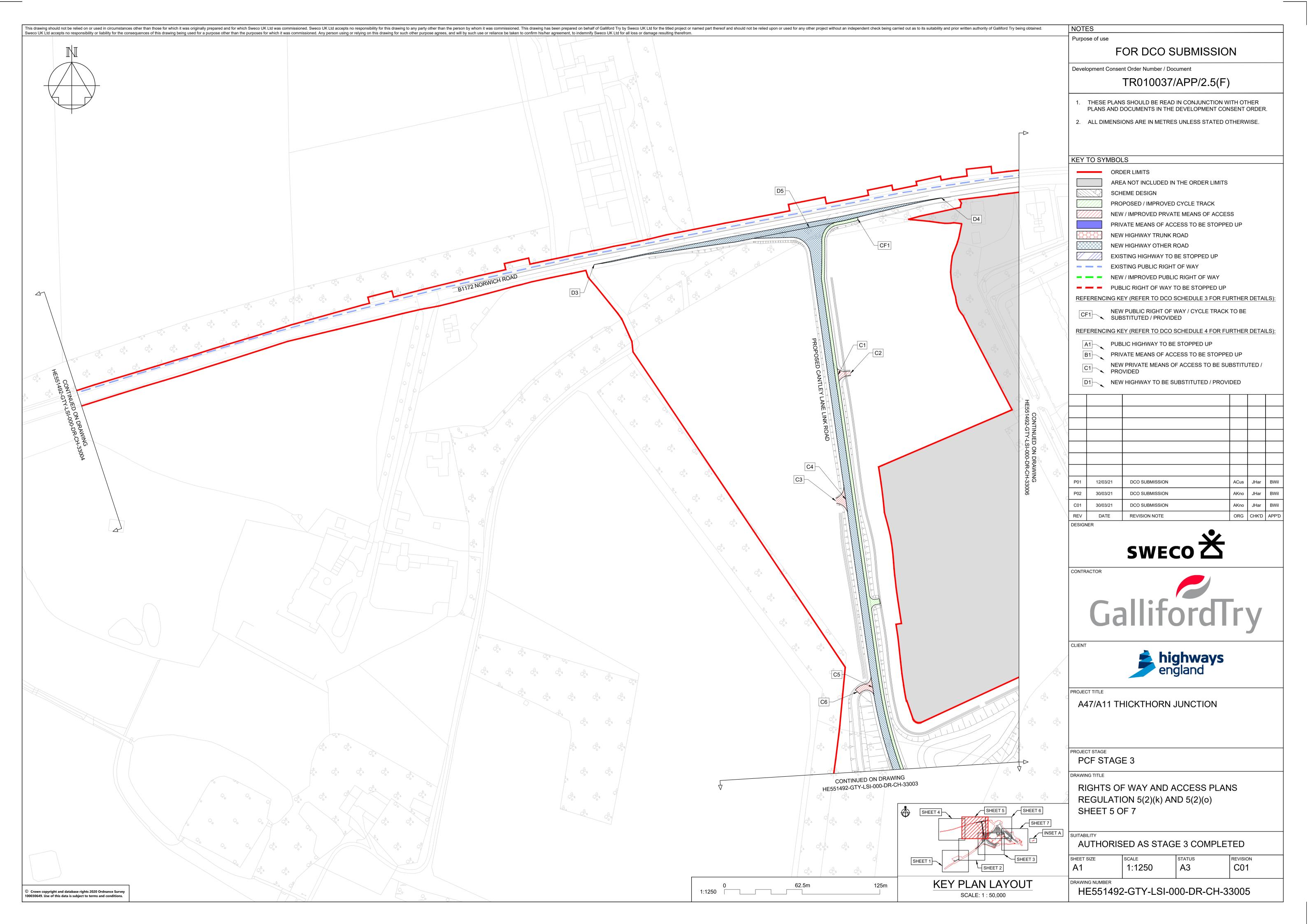
ty of Galliford Try being obtained.										
$\frac{1}{2}$ $\frac{1}$	Purpose of use FOR DCO SUBMISSION									
	Devel	Development Consent Order Number / Document TR010037/APP/2.5(C)								
a ç ^e e ç ^e e	1.	1. THESE PLANS SHOULD BE READ IN CONJUNCTION WITH OTHER PLANS AND DOCUMENTS IN THE DEVELOPMENT CONSENT ORDER.								
¢°°° €	2.	2. ALL DIMENSIONS ARE IN METRES UNLESS STATED OTHERWISE.								
	KEY	TO SYMBO	LS							
2 2		ARE	IEME DESIGN POSED / IMPRO	ED IN THE ORDEI DVED CYCLE TRA RVATE MEANS C	ACK					
		NEV	V HIGHWAY TRU V HIGHWAY OTH	HER ROAD						
			STING PUBLIC F V / IMPROVED P	Y TO BE STOPPE RIGHT OF WAY PUBLIC RIGHT OF VAY TO BE STOP	WAY					
	REF	E1 NEV		DCO SCHEDULE (T OF WAY / CYCLI OVIDED			LS):			
		A1 PUB B1 PRIN C1 NEV PRC	UIC HIGHWAY 1 ATE MEANS O V PRIVATE MEA VIDED	DCO SCHEDULE	JP STOPPED UP O BE SUBSTITI		<u>LS):</u>			
				BE SUBSTITUTE						
	P01	12/03/21	DCO SUBMISSI	ON	ACus	JHar	BWil			
	P02 C01	30/03/21 30/03/21	DCO SUBMISSI		AKno AKno	JHar JHar	BWil BWil			
	REV DESIGN	DATE	REVISION NOT		ORG	СНК'D	APP'D			
			SWI		×					
		Ga	allií	For	/ Tr	У				
	CLIENT	-		highwa england	iys					
		CT TITLE 47/A11 TH	HICKTHOF	RN JUNCTI	NC					
		CT STAGE	E 3							
	RI RI		ON 5(2)(k)	D ACCESS AND 5(2)(d						
SHEET 5 SHEET 6 SHEET 7 INSET A	SUITAB	ILITY	ED AS ST	AGE 3 COM	MPLETED					
SHEET 7	SUITAB	ILITY JTHORIS	SED AS ST	AGE 3 CON STATUS A3	VPLETED REVISI C0					

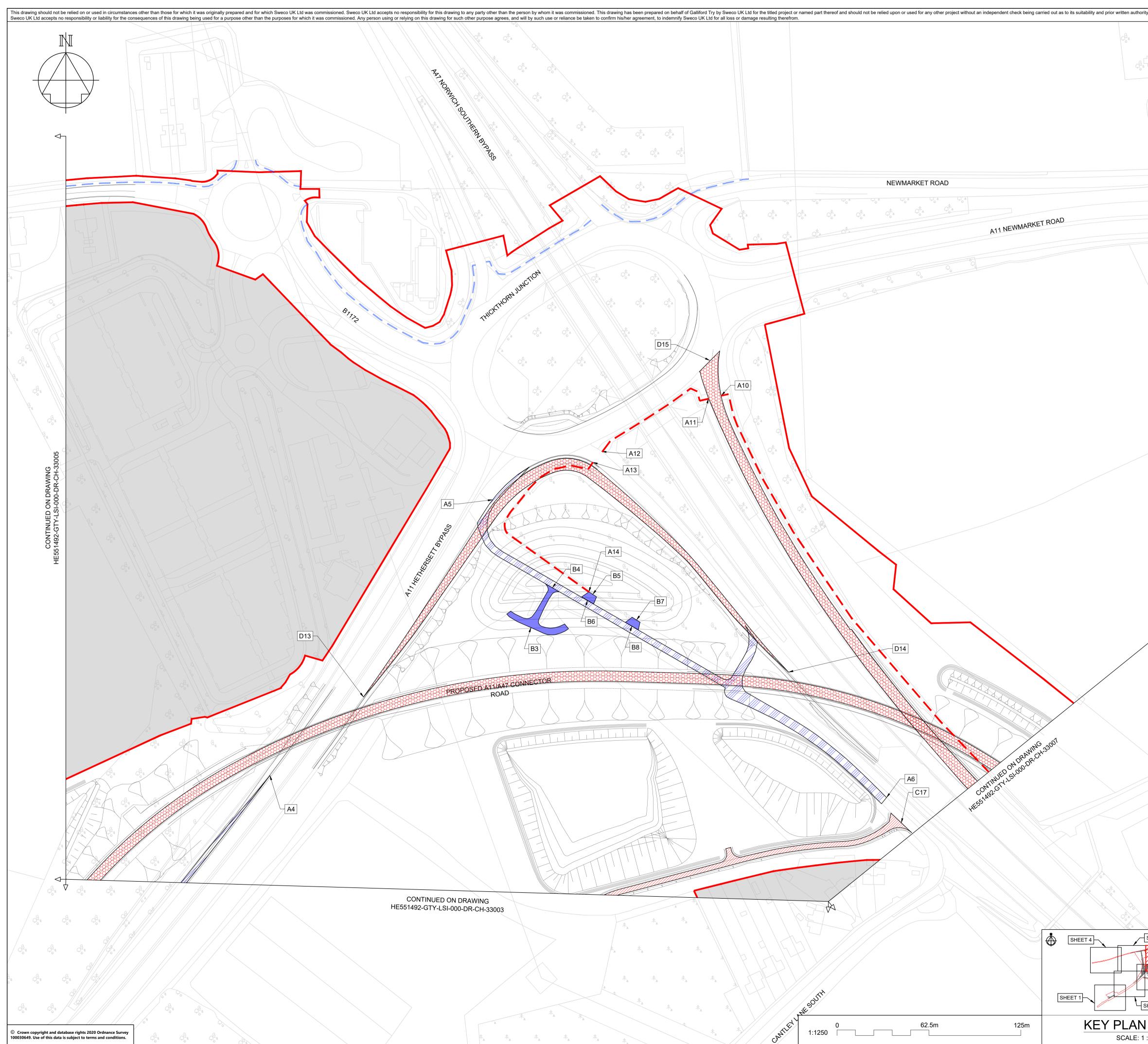


y of Galliford Try being obtained.	NOTE	ES							
	FOR DCO SUBMISSION								
	Development Consent Order Number / Document TR010037/APP/2.5(D)								
				E DEVELOPMENT CON			-		
4									
	KEY .								
			ER LIMITS A NOT INCLUDED IN	N THE ORDER LIMITS					
			EME DESIGN POSED / IMPROVED						
				TE MEANS OF ACCES	SS				
LANE SOUTH			ATE MEANS OF AC	CESS TO BE STOPPE	DUP				
Int			HIGHWAY OTHER						
			TING HIGHWAY TO						
	-		//IMPROVED PUBLI						
Ξ	REF			TO BE STOPPED UP SCHEDULE 3 FOR FL	JRTHEF	R DETAI	ILS):		
CONTINUED ON DRAWING HE551492-GTY-LSI-000-DR-CH-33007		NEW	PUBLIC RIGHT OF	WAY / CYCLE TRACK					
NTINL 92-GT		ヽ SUB	STITUTED / PROVID	SCHEDULE 4 FOR FL	IRTHEE		II S) [.]		
LSI-0			LIC HIGHWAY TO BE				<u></u>		
CONTINUED ON DRAWING 1492-GTY-LSI-000-DR-CH-3	E			CESS TO BE STOPPE					
-CH-33			VIDED	OF ACCESS TO BE SU		IED/			
3007			/ HIGHWAY TO BE S	UBSTITUTED / PROV	IDED				
					<u> </u>				
86									
	P01 P02	12/03/21	DCO SUBMISSION		ACus	JHar	BWil		
	C01	30/03/21 30/03/21	DCO SUBMISSION		AKno AKno	JHar JHar	BWil BWil		
	REV DESIGN	DATE	REVISION NOTE		ORG	CHK'D	APP'D		
				↓					
<u> </u>			SWEG	o达					
	CONTRA	ACTOR							
		C	11:C	ord	-				
		50	HIIT	orai		V			
	CLIENT		📥 hi	apwaye					
			en	ghways gland					
	PROJEC		HICKTHORN	JUNCTION					
	PROJEC	CT STAGE							
	PC	CF STAG	E 3						
			- WAY AND A ON 5(2)(k) AN		Сr				
SHEET 5 SHEET 6		HEET 3 C		× / /					
SHEET 7	CI IITA C								
	SUITABI		ED AS STAG	E 3 COMPLE	TED				
SHEET 3	SHEET S	SIZE	SCALE	STATUS	REVISIO				
	A1		1:1250	A3	C01				
LAYOUT : 50,000			2-GTY-LSI-0	00-DR-CH-3	3003	3			
	1								



ity of Galliford Try being obtained.	NOTES								
	Purpose	of use	OR DCO	SUBMIS	SION	J			
OMPLETENESS, DPOSED HERE	Development Consent Order Number / Document TR010037/APP/2.5(E)								
	1. THESE PLANS SHOULD BE READ IN CONJUNCTION WITH OTHE								
			OOCUMENTS IN T						
	KEY TO) SYMBOL							
		ARE	ER LIMITS A NOT INCLUDEE EME DESIGN) IN THE ORDER	LIMITS				
			POSED / IMPROV			3			
			ATE MEANS OF /	ACCESS TO BE S					
			/ HIGHWAY OTHE STING HIGHWAY 1		UP				
			TING PUBLIC RIG		VAY				
E CARACTER A	REFER		LIC RIGHT OF WA				<u>DE</u>		
E551A92-G	CF1	_	/ PUBLIC RIGHT (STITUTED / PRO\		TRACK T	O BE			
GTY-LS C			EY (REFER TO DO			THER	DE		
HE551492-GTY-LSI-000-DR-CH-33005	B1		ATE MEANS OF /	ACCESS TO BE S	STOPPED		ידבי		
		PRO	/ HIGHWAY TO BE						
	P01	12/03/21	DCO SUBMISSION			ACus AKno	JHar	BWil BWil	
	C01	30/03/21	DCO SUBMISSION			AKno	JHar JHar	BWil	
	REV DESIGNER	DATE	REVISION NOTE			ORG	CHK'D	APP'D	
			SWE	coŻ	5				
	CONTRAC	TOR	· · · · ·						
		Ga	llif	orc	Π		V		
	CLIENT								
	highways england								
	PROJECT TITLE								
	A47/A11 THICKTHORN JUNCTION								
	PROJECT STAGE PCF STAGE 3								
	PCF STAGE 3 DRAWING TITLE								
	DRAWING	TITLE				c			
	drawing RIG REC	HTS OF	= WAY AND ON 5(2)(k) /			S			
SHEET 5 SHEET 6 SHEET 7	drawing RIG REC		ON 5(2)(k) /			S			
	DRAWING RIG REC SHE	TITLE HTS OF GULATI EET 4 O	ON 5(2)(k) /	AND 5(2)(o)				
SHEET 7	DRAWING RIG REC SHE	TITLE HTS OF GULATIO EET 4 O	ON 5(2)(k) /)F 7	AND 5(2)(o) IPLET				





ity of Galliford Try being obtained.	NOTE	S							
and a construction of the	Purpos	se of use	OR DCO S	UBMISSI	NC				
A A A A A A A A A A A A A A A A A A A	Develo		nt Order Number / Doc						
			TR010037//	APP/2.5(0	G)				
		1. THESE PLANS SHOULD BE READ IN CONJUNCTION WITH OTHER PLANS AND DOCUMENTS IN THE DEVELOPMENT CONSENT ORDER.							
	2.	ALL DIMENSI	ONS ARE IN METRES	UNLESS STATED	OTHERV	VISE.			
$\beta_{a} \qquad \varphi_{a}^{\beta_{a}} \qquad \varphi_{a}^{\beta_{a}} \qquad \varphi_{a}^{\beta_{a}}$									
	KEY T		_S						
		ARE	A NOT INCLUDED IN	THE ORDER LIMI	ſS				
			EME DESIGN POSED / IMPROVED	CYCLE TRACK					
			/ / IMPROVED PRVAT /ATE MEANS OF ACC						
		~~~~	/ HIGHWAY TRUNK R / HIGHWAY OTHER R						
		EXIS	STING HIGHWAY TO E	BE STOPPED UP					
			TING PUBLIC RIGHT / / IMPROVED PUBLIC						
	REFI		LIC RIGHT OF WAY T EY (REFER TO DCO S				ILS):		
	CF	1	/ PUBLIC RIGHT OF V STITUTED / PROVIDE		СК ТО ВЕ				
	REFI		EY (REFER TO DCO S		FURTHEF	R DETA	ILS):		
	A		LIC HIGHWAY TO BE		PED UP				
			/ PRIVATE MEANS OF			JTED /			
	D		/ HIGHWAY TO BE SU	IBSTITUTED / PRO	OVIDED				
	P01	12/03/21	DCO SUBMISSION		ACus	JHar	BWil		
	P02	30/03/21	DCO SUBMISSION		AKno	JHar	BWil		
	C01	30/03/21	DCO SUBMISSION		Allen	JHar	BWil		
	REV	DATE	REVISION NOTE		AKno ORG	CHK'D	APP'D		
	REV DESIGN	DATE	REVISION NOTE	<b>•</b>	ORG	-	APP'D		
		DATE	REVISION NOTE	:o <b>送</b>	ORG	-	APP'D		
A		DATE		:o <b>达</b>	ORG	-	APP'D		
A	DESIGN	DATE ER ACTOR	REVISION NOTE		ORG	СНК'Д	APP'D		
	DESIGN	DATE ER ACTOR	REVISION NOTE		ORG	СНК'Д	APP'D		
	DESIGN	DATE ER ACTOR	REVISION NOTE		ORG	СНК'Д	APP'D		
	DESIGN	DATE ER ACTOR		brd		СНК'Д	APP'D		
	CONTRA	DATE ER ACTOR		brd		СНК'Д	APP'D		
	CONTRA	DATE ER ACTOR	REVISION NOTE	brd		СНК'Д	APP'D		
	CONTR	DATE ER ACTOR		prof ghways gland		СНК'Д	APP'D		
	CONTR	DATE ER ACTOR		prof ghways gland		СНК'Д	APP'D		
	CONTR	DATE ER ACTOR		prof ghways gland		СНК'Д	APP'D		
	CONTR/ CONTR/ CLIENT PROJEC	DATE ER ACTOR T TITLE 7/A11 TH	REVISION NOTE	prof ghways gland		СНК'Д	APP'D		
	CONTR/ CONTR/ CLIENT PROJEC	DATE ER ACTOR T TITLE T TITLE T STAGE CF STAGE	REVISION NOTE	prof ghways gland		СНК'Д	APP'D		
	CONTRA CONTRA CONTRA PROJEC A4 PROJEC PC DRAWIN RI	DATE ER ACTOR T TITLE 7/A11 TH 7/A11 TH T STAGE CF STAG G TITLE GHTS OI	REVISION NOTE	CCESS PLA		СНК'Д	APP'D		
SHEET 5	CONTRA CONTRA CONTRA PROJEC A4 PROJEC PC DRAWIN RI RE	DATE ER ACTOR T TITLE 7/A11 TH 7/A11 TH T STAGE CF STAG G TITLE GHTS OI	REVISION NOTE SWEC Ilife iccontinue HICKTHORN J E 3 E 3 E WAY AND A ON 5(2)(k) AN	CCESS PLA		СНК'Д	APP'D		
SHEET 7	CONTRA CONTRA CONTRA PROJEC A4 PROJEC PC DRAWIN RI RE	DATE ER ACTOR T TITLE T STAGE CF STAG G TITLE GHTS OI EGULATI	REVISION NOTE SWEC Ilife iccontinue HICKTHORN J E 3 E 3 E WAY AND A ON 5(2)(k) AN	CCESS PLA		СНК'Д	APP'D		
	CONTRA CONTRA CONTRA CLIENT CLIENT PROJEC A4 PROJEC A4 PROJEC C PC C C R C R C R C R C R C R C R C R	DATE ER ACTOR T TITLE T TITLE T STAGE CF STAG G TITLE GHTS OI GULATI IEET 6 C	REVISION NOTE SWEC Ilife iccontinue HICKTHORN J E 3 E 3 E WAY AND A ON 5(2)(k) AN	CCESS PLA D 5(2)(0)		СНК'Д	APP'D		
SHEET 7 INSET A SHEET 3	CONTRA CONTRA CONTRA CLIENT CLIENT PROJEC A4 PROJEC PC DRAWIN RI RE SHEET S	DATE ER ACTOR T TITLE T TITLE T STAGE CF STAG G TITLE GHTS OI EGULATI IEET 6 C	REVISION NOTE SWEC Ilife icited icited scale	CCESS PLA D 5(2)(0) E 3 COMPL			APP'D		
SHEET 7 INSET A	CONTRA CONTRA CONTRA CLIENT PROJEC A4 PROJEC A4 PROJEC A4 SHEET S A1	DATE ER ACTOR T TITLE T TITLE T STAGE CF STAG G TITLE GHTS OI EGULATI IEET 6 C	REVISION NOTE SWEC Ilife icited icited second E 3 ED AS STAGE	CCESS PLA D 5(2)(0)			APP'D		



ty of Galliford Try being obtained.							
$ \begin{array}{cccccccccccccccccccccccccccccccccccc$	Purpo	se of use	OR DCO S	UBMISSIC	N		
$\begin{array}{c} \varphi_{0}^{k} \\ \varphi_{0}^{2} \\$	Develo		nt Order Number / Doo TR010037/	^{cument} /APP/2.5(H	)		
		PLANS AND D	OCUMENTS IN THE	) IN CONJUNCTION V DEVELOPMENT CO S UNLESS STATED (	NSENT	ORDER	l.
	KEY .	TO SYMBOL	_S				
	CF REF A B	ARE SCH PRO PRO PRIV PRIV PRIV PRIV EXIS EXIS EXIS EXIS EXIS EXIS EXIS EXIS	EME DESIGN POSED / IMPROVED / / IMPROVED PRVAT /ATE MEANS OF ACC / HIGHWAY TRUNK F / HIGHWAY TRUNK F / HIGHWAY OTHER F STING HIGHWAY TO STING PUBLIC RIGHT / / IMPROVED PUBLI LIC RIGHT OF WAY EY (REFER TO DCO STITUTED / PROVID EY (REFER TO DCO STITUTED / PROVID	TE MEANS OF ACCE CESS TO BE STOPPI ROAD ROAD BE STOPPED UP T OF WAY C RIGHT OF WAY TO BE STOPPED UP SCHEDULE 3 FOR FI WAY / CYCLE TRACK ED SCHEDULE 4 FOR FI	SS ED UP URTHER TO BE URTHER ED UP JBSTITU	R DETAI	
					<u> </u>		
	-						
	P01 P02	12/03/21 30/03/21	DCO SUBMISSION		ACus AKno	JHar JHar	BWil BWil
	C01	30/03/21	DCO SUBMISSION		AKno	JHar	BWil
	REV	DATE	REVISION NOTE	ᇮᅕ	ORG	СНК'Д	APP'D
	CONTR	Ga	allif			y	
	2		en	<b>ghways</b> gland			
	PROJEC		HICKTHORN	JUNCTION			
		CT STAGE CF STAG	E 3				
SHEET 5 SHEET 6 SHEET 7	RI RE	GHTS OF	ON 5(2)(k) AN	ACCESS PLA ND 5(2)(0)	NS		
	SUITABI	JTHORIS	ED AS STAG	E 3 COMPLE			
SHEET 2	A1		1:1250	A3	C0 ²		
		NG NUMBER E551492	2-GTY-LSI-0	- 00-DR-CH-3	33007	7	
: 50,000							